RET: CONNIZ ARTHUR

CS-08-23 Contract Nor <u>CN08-76</u> N/A

AGREEMENT

February THIS AGREEMENT dated this 13th dav of 2008, by and between the BOARD OF COUNTY COMMISSIONERS OF NASSAU COUNTY, FLORIDA, a political subdivision of the State of Florida, hereinafter referred to as the "County", and DAVID A. BARBER, VIOLET A. WATKINS, JANETTE B. RICE, and GLENDA E. NIX, whose address is 5052 First Coast Fernandina Beach, Highway, #1, FL32034, hereinafter referred to as "Grantor".

FOR and IN CONSIDERATION of ten and no/100 Dollars (\$10.00), and other mutually agreed upon consideration, the parties agree as follows:

1. Grantor hereby grants to the County a temporary construction easement to the real property set forth in the attached Exhibit "A".

2. This temporary construction easement shall be in full force and effect for four (4) months. The four (4) month period referenced herein shall commence on the date construction commences, pursuant to the terms set forth in Paragraph 12.

3. County shall have the right to extend the Temporary Construction Easement for one (1) additional four (4) month period upon written notification to Grantor. If the County exercises this right to extend the Temporary

1

INSTR # 200804158. OR Book 1551, Page 431, Pages 7, Recorded 02:15/2008 at 09:11 AM, John A Crawford, Nassau County Clerk of Circuit Court Rec. Fee \$61.00 #1

Page 1522, public records of Nassau County, Florida. This Agreement corrects the Agreement recorded at OR Book 1500, *

Construction Easement, the County shall pay to the Grantor an additional \$15,000.00 within forty-five (45) days of the initial execution of the extension of this Agreement.

4. This Temporary Construction Easement is required due to the County's Scott Road Drainage Project. The temporary easement by Grantor shall allow the County to enter upon the property to place the pipes and any and all work associated with laying the pipes.

5. The County agrees to place a fence on the Karen Street side of the ditch, subject to confirmation that Grantor owns the property on that side of the ditch. Grantor to provide a survey and title company certification confirming ownership of the property, upon which the fence shall be placed on the property. Said documents to be reviewed by the County attorney, and if the documents indicate ownership, the fence shall be placed on the property.

6. The County further agrees that it will replace the survey markers and will ensure that no more trees are damaged and will remove the two (2) trees that are damaged. The two (2) trees to be identified by Grantor and confirmed by the Engineering Services Director.

 Grantor acknowledges receipt of the sum of \$5,000.00 from the County.

8. Grantor is represented by Ben Celso, Esquire, and has read this Agreement and understands the provisions set forth herein.

9. Grantor shall grant and execute a permanent 30' maintenance easement to the County for permanent maintenance of the pipes/ditch. The legal description of the easement is set forth in Exhibit "B". The permanent maintenance easement shall allow the County to enter upon the easement at any time for maintenance of the pipes.

10. If a dispute arises as to the terms and conditions of this Agreement and mediation or litigation ensues, the prevailing party shall be entitled to attorney's fees and costs.

11. Grantor waives any claims they have of whatever type and/or nature or may have in the future subject to the terms of this Agreement.

12. The County shall notify the Grantor as to the date that construction will commence. The four (4) month period referenced herein shall commence on the date construction commences.

13. Time is of the essence.

THE PURPOSE OF THIS AGREEMENT IS TO REFORM THE AGREEMENT BY AND BETWEEN THE PARTIES HERETO DATED MAY 9, 2007, RECORDED IN OFFICIAL RECORDS BOOK 1500, PAGE, 1522, NASSAU COUNTY RECORDS; PARAGRAPH NINE OF SAID AGREEMENT INACCURATELY STATED THE WIDTH OF THE PERMENANT MAINTENANCE EASEMENT AS THIS DOCUMENT CORRECTLY STATES THAT A PERMENANT 15'. MAINTENANCE EASEMENT 30' IN WIDTH WAS CONVEYED TO THE SAID WAS MADE BY THE COUNTY ; CONVEYANCE PERTPETUAL MAINTENANCE AGREEMENT DATED MAY 9, 2007, AND RECORDED IN OFFICIAL RECORDS BOOK 1500, PAGE 1516, NASSAU COUNTY RECORDS.

> BOARD OF COUNTY COMMISSIONERS NASSAU COUNTY, FLORIDA

e Harchill

MARIANNE MARSHALL Its: Chair

Attest as to Chair's Signature:

JOHN A. CRAWFORD

Its: Ex-Officio Clerk

Approved as to form by the Nassau County Attorney

DAVID A. HALLMAN

"GRANTOR"

VIOLET A. WATKINS a/k/a Violet Barber Watkins by Janette Rice, as Attorney in Fact, per POA, as recorded in OR Book <u>1411</u>, Page <u>239-240</u> Nassau County, Florida

JANETTE B. RICE

ر ۹۰ م ۹۹ - ۱۹۹۹ - ۱۹۹۹ ۱۹

te B Rea

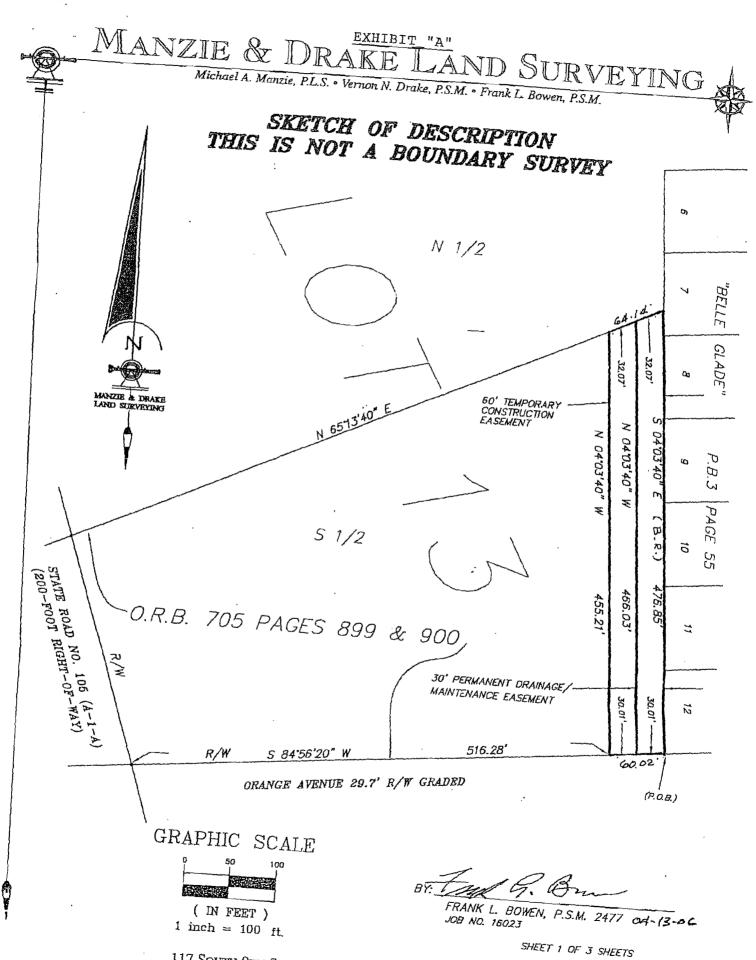
DAVID A. BARBER by Janette Rice, as Attorney in Fact, per POA, as Recorded in OR Book <u>1411</u>, Page<u>26(-362</u>, Nassau County, Florida

alle & fue

GLEN**ÓA** E. NIX By Janette Rice, as Attorney in Fact, per POA, as Recorded in OR Book <u>1411</u>, Page <u>263-364</u>, Nassau County, Florida

STATE OF FLORIDA COUNTY OF NASSAU

The FOREGOING INSTRUMENT WAS ACKNOWLEDGED BEFORE ME ON JANUARY 18,2008, BY DAVIDABABARBER, VIOLET A. WATKINS, GLENDA E. NIX, by ATTORNEY IN FACT, JANETTE RICE, AND JANETTE RICE, INDIVIDUALLY, Who IS PERSONALLY KNOWN TO ME OR WHU PRODUCED FLDL # R200-422-46-624-0 (EX. 4/4/08) AS IDENTIFICATION AND WHO DID TAKE AN OATH. MOTARY PUBLIC SUSAND. STURGES



117 South 9th Street, Fernandina Beach, FL 32034

Manzie & Drake Land Surveying

Michael A. Manzie, P.L.S. • Vernon N. Drake, P.S.M. • Frank L. Bowen, P.S.M.

LEGAL DESCRIPTION TEMPORARY 60 FOOT CONSTRUCTION EASEMENT APRIL 13, 2006

A PORTION OF THE SOUTH ONE-HALF OF LOT 13, A SUBDIVISION OF A PORTION OF SECTION 15, TOWNSHIP 2 NORTH, RANGE 28 EAST, NASSAU COUNTY, FLORIDA, ACCORDING TO THE PLAT THEREOF RECORDED IN DEED BOOK "Y", PAGE 128, OF THE PUBLIC RECORDS OF NASSAU COUNTY, FLORIDA, BEING MORE PARTICULARLY DESCRIBED AS FOLLOWS:

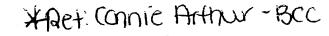
BEGIN AT THE SOUTHWEST CORNER OF LOT 12, "BELLE GLADE", ACCORDING TO THE PLAT THEREOF RECORDED IN PLAT BOOK 3, PAGE 55, OF THE PUBLIC RECORDS OF NASSAU COUNTY, FLORIDA, BEING ALSO THE SOUTHEAST CORNER OF THE SOUTH ONE-HALF OF SAID LOT 13; THENCE SOUTH 84°56'20" WEST, ALONG THE SOUTHERLY LINE OF SAID LOT 13, AND ALONG THE NORTHERLY RIGHT-OF-WAY LINE OF ORANGE AVENUE (A 29.7 FOOT RIGHT-OF-WAY), A DISTANCE OF 60.02 FEET; THENCE NORTH 04°03'40" WEST, DEPARTING SAID RIGHT-OF-WAY, A DISTANCE OF 455.21 FEET TO THE NORTHERLY LINE OF THE SOUTH ONE-HALF OF SAID LOT 13, BEING ALSO THE NORTHERLY LINE OF LANDS DESCRIBED IN OFFICIAL RECORD BOOK 705, PAGES899-900, OF THE PUBLIC RECORDS OF NASSAU COUNTY, FLORIDA; THENCE NORTH 65°13'40" EAST, ALONG SAID NORTHERLY LINE, A DISTANCE OF 64.14 FEET TO THE NORTHEAST CORNER OF THE SOUTH ONE-HALF OF SAID LOT 13, BEING ALSO THE WESTERLY LINE OF SAID "BELLE GLADE"; THENCE SOUTH 04'03'40" WEST, ALONG SAID WESTERLY LINE, AND ALONG THE EASTERLY LINE OF THE SOUTH ONE-HALF LOT SAID LOT 13, A DISTANCE OF 476.85 FEET TO THE POINT OF BEGINNING.

CONTAINING 0.642 ACRES MORE OR LESS.

Fred K.

FRANK L. BOWEN, P.S.M. 04-13-06 FLORIDA REGISTRATION NO. 2477 JOB NO. 16023

SHEET 3 OF 3



Ş

111

INSTR # 200717000, OR Book 1500, Page 1522, Pages 13, Recorded 05/24/2007 at 08:34 AM, John A Crawford, Nassau County Clerk of Circuit Court Rec. Fee \$112.00 #2

AGREEME1. _

THIS AGREEMENT dated this <u>9th</u> day of <u>May</u>, 2007, by and between the **BOARD OF COUNTY COMMISSIONERS OF NASSAU COUNTY, FLORIDA, a political subdivision of the State of Florida**, hereinafter referred to as the "County", and **DAVID A. BARBER, VIOLET A. WATKINS, JANETTE B. RICE, and GLENDA E. NIX,** whose address is 5052 First Coast Highway, #1, Fernandina Beach, FL 32034, hereinafter referred to as "Grantor".

FOR and IN CONSIDERATION of ten and no/100 Dollars (\$10.00), and other mutually agreed upon consideration, the parties agree as follows:

1. Grantor hereby grants to the County a temporary construction easement to the real property set forth in the attached Exhibit "A".

2. This temporary construction easement shall be in full force and effect for four (4) months. The four (4) month period referenced herein shall commence on the date construction commences, pursuant to the terms set forth in Paragraph 12.

3. County shall have the right to extend the Temporary Construction Easement for one (1) additional four (4) month period upon written notification to Grantor. If the County exercises this right to extend the Temporary

Construction Easement, the County shall pay to the Grantor an additional \$15,000.00 within forty-five (45) days of the initial execution of the extension of this Agreement.

.

4. This Temporary Construction Easement is required due to the County's Scott Road Drainage Project. The temporary easement by Grantor shall allow the County to enter upon the property to place the pipes and any and all work associated with laying the pipes.

5. The County agrees to place a fence on the Karen Street side of the ditch, subject to confirmation that Grantor owns the property on that side of the ditch. Grantor to provide a survey and title company certification confirming ownership of the property, upon which the fence shall be placed on the property. Said documents to be reviewed by the County attorney, and if the documents indicate ownership, the fence shall be placed on the property.

6. The County further agrees that it will replace the survey markers and will ensure that no more trees are damaged and will remove the two (2) trees that are damaged. The two (2) trees to be identified by Grantor and confirmed by the Engineering Services Director.

7. Grantor acknowledges receipt of the sum of \$5,000.00 from the County.

8. Grantor is represented by Ben Celso, Esquire, and has read this Agreement and understands the provisions set forth herein.

• •

9. Grantor shall grant and execute a permanent 15' maintenance easement to the County for permanent maintenance of the pipes/ditch. The legal description of the easement is set forth in Exhibit "B". The permanent maintenance easement shall allow the County to enter upon the easement at any time for maintenance of the pipes.

10. If a dispute arises as to the terms and conditions of this Agreement and mediation or litigation ensues, the prevailing party shall be entitled to attorney's fees and costs.

11. Grantor waives any claims they have of whatever type and/or nature or may have in the future subject to the terms of this Agreement.

12. The County shall notify the Grantor as to the date that construction will commence. The four (4) month period referenced herein shall commence on the date construction commences.

13. Time is of the essence.

BOARD OF COUNTY COMMISSIONERS NASSAU COUNTY, FLORIDA

INBOTHAM

Is: Chairman

Attest as to Chairman's Signature:

JOHN A. CRAWFORD Its: Ex-Officio Clerk

Approved as to form by the Nassau County Attorney

MICHAEL S. - MULLIN DAVID A. HALLMAN

"GRANTOR"

VZOLET A. WATKINS a/k/a Violet Barber Watkins by Janette Rice, as Attorney in Fact, per POA, as recorded in OR Book <u>[4]]</u>, Page <u>259-260</u>, Nassau County, Florida

S Rice

DAVID A. BARBER by Janette Rice, as Attorney in Fact, per POA, as Recorded in OR Book <u>1411</u>, Page <u>Juit 22</u> Nassau County, Florida

(signatures continue on next page)

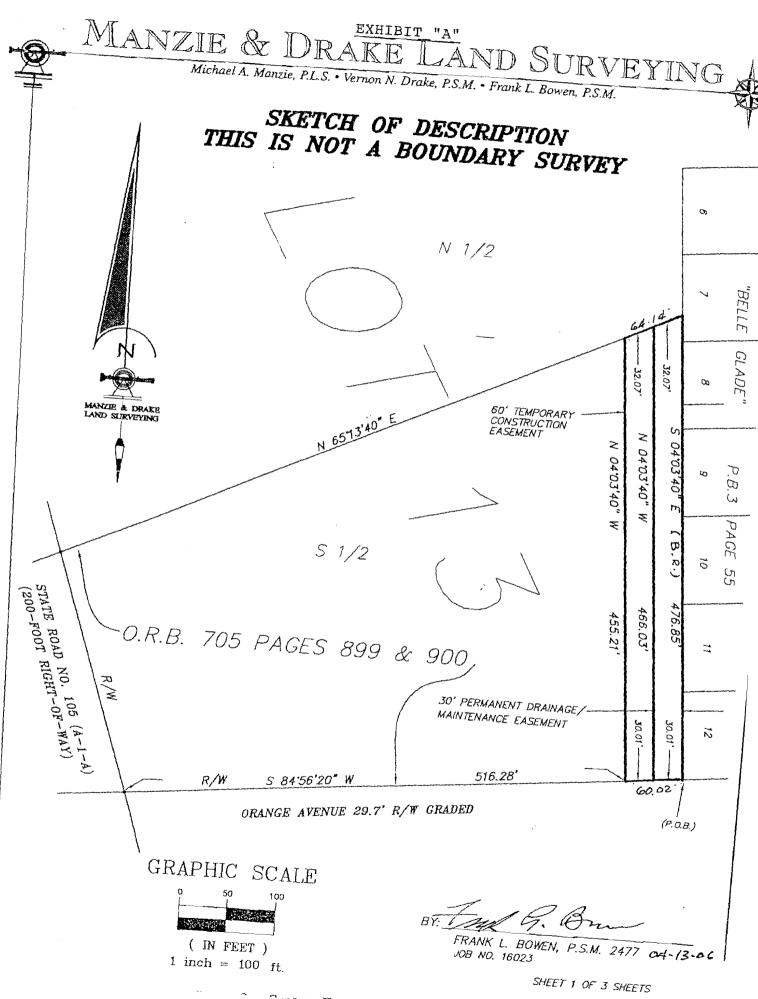
REVIEWED BY GENE KNAGA DEPUTY COMPTROLLER ATE 5/9/07

Rice B. RICE METTE

mette & kace

GLEADA E. NIX By Janette Rice, as Attorney in Fact, per POA, as Recorded in OR Book <u>1411</u>, Page <u>213-214</u>, Nassau County, Florida

h/anne/scott-road/barber-temp-const-easement



The Private FI 32034

Manzie & Drake Land Surveying

Michael A. Manzie, P.L.S. • Vernon N. Drake, P.S.M. • Frank L. Bowen, P.S.M. LEGAL DESCRIPTION

TEMPORARY 60 FOOT CONSTRUCTION EASEMENT

APRIL 13, 2006

A PORTION OF THE SOUTH ONE-HALF OF LOT 13, A SUBDIVISION OF A PORTION OF SECTION 15, TOWNSHIP 2 NORTH, RANGE 28 EAST, NASSAU COUNTY, FLORIDA, ACCORDING TO THE PLAT THEREOF RECORDED IN DEED BOOK "Y", PAGE 128, OF THE PUBLIC RECORDS OF NASSAU COUNTY, FLORIDA, BEING MORE PARTICULARLY DESCRIBED AS FOLLOWS:

BEGIN AT THE SOUTHWEST CORNER OF LOT 12, "BELLE GLADE", ACCORDING TO THE PLAT THEREOF RECORDED IN PLAT BOOK 3, PAGE 55, OF THE PUBLIC RECORDS OF NASSAU COUNTY, FLORIDA, BEING ALSO THE SOUTHEAST CORNER OF THE SOUTH ONE-HALF OF SAID LOT 13; THENCE SOUTH 84°56'20" WEST, ALONG THE SOUTHERLY LINE OF SAID LOT 13, AND ALONG THE NOR THERLY RIGHT-OF-WAY LINE OF ORANGE AVENUE (A 29.7 FOOT RIGHT-OF-WAY), A DISTANCE OF 60.02 FEET; THENCE NOR TH 04°03'40" WEST, DEPARTING SAID RIGHT-OF-WAY, A DISTANCE OF 455.21 FEET TO THE NOR THERLY LINE OF THE SOUTH ONE-HALF OF SAID LOT 13, BEING ALSO THE NOR THERLY LINE OF LANDS DESCRIBED IN OFFICIAL RECORD BOOK 705, PAGES899-900, OF THE PUBLIC RECORDS OF NASSAU COUNTY, FLORIDA; THENCE NOR TH 65°13'40" EAST, ALONG SAID NOR THERLY LINE, A DISTANCE OF 64.14 FEET TO THE NOR THEAST CORNER OF THE SOUTH ONE-HALF OF SAID LOT 13, BEING ALSO THE WESTERLY LINE OF SAID "BELLE GLADE"; THENCE SOUTH 04°03'40" WEST, ALONG SAID WESTERLY LINE, AND ALONG THE EASTERLY LINE OF THE SOUTH ONE-HALF LOT SAID LOT 13, A DISTANCE OF 476.85 FEET TO THE POINT OF BEGINNING.

CONTAINING 0.642 ACRES MORE OR LESS.

-Fal h. G

FRANK L. BOWEN, P.S.M. 04-13-06 FLORIDA REGISTRATION NO. 2477 JOB NO. 16023

SHEET 3 OF 3

This instrument prepared by: DAVID A. HALLMAN, Attorney at Law, Post Office Box 1010, Fernandina Beach, FL 32035.

PERPETUAL MAINTENANCE AGREEMENT

THIS AGREEMENT dated this <u>9th</u> day of <u>May</u>, 2007, by and between the **BOARD OF COUNTY COMMISSIONERS OF NASSAU COUNTY, FLORIDA, a political subdivision of the State of Florida**, hereinafter referred to as the "County", and **DAVID A. BARBER, VIOLET A. WATKINS, JANETTE B. RICE**, **and GLENDA E. NIX**, and their successors and assigns, whose address is 5052 First Coast Highway, #1, Fernandina Beach, FL 32034, hereinafter referred to as "Grantor".

FOR and IN CONSIDERATION of ten and no/100 Dollars (\$10.00), and other mutually agreed upon consideration, the parties agree as follows:

1. Grantor hereby grants to the County a perpetual maintenance easement in, over, under, upon, and through the real property set forth in the attached Exhibit "A".

 This perpetual maintenance easement shall be for the purpose of maintaining stormwater drainage ditch(s), including pipes.

3. This perpetual maintenance easement is required due to the County's Scott Road Drainage Project.

4. County shall have the right to enter upon the property described in Exhibit "A" for the purposes set forth herein. The entry shall be at anytime and may include personnel and equipment.

5. The County agrees that in the event of service or repairs to any drainage lines, performed under this perpetual easement, wherein the surface condition of the property is disturbed, that the County will ensure that said surface condition of the land is returned to a comparable state to that prior to the commence of the repairs or service.

6. The maintenance easement shall run with the property and include Grantor's successors, assigns, and heirs. Should Grantor sell the main fee property, Grantor shall notify the County and shall provide copies of the notification to the buyer(s) and an acknowledgement by the Buyers of the easement.

7. This Agreement shall be recorded.

8. This Agreement is to be construed as though made in and to be performed in the State of Florida and is to be governed by the laws of Florida in all respects without

reference to the laws of any other state or nation. The venue of any action taken pursuant to this Contract shall be in Nassau County, Florida.

9. Grantor has read this Agreement and understands the provisions set forth herein, and Grantor has the authority to execute said Agreement.

10. Should either party seek to enforce this Agreement, the prevailing party shall be entitled to attorney's fees and costs.

11. Time is of the essence.

BOARD OF COUNTY COMMISSIONERS NASSAU COUNTY, FLORIDA

JAMB. HIGGINBOTHAM Its: Chairman

Attest as to Chairman's Signature:

JOHN A. CRAWFORD Its: Ex-Officio Člerk

Approved as to form by the Nassau County Attorney

DAVID A. HALLMAN

REVIEWED BY GENE KNAGA DEPUTY COMPTROLLER Sere Thuga Date 5/9/07

(Signatures continued on next page)

"GRANTOR"

6. Ruce

VIOLET Á. WATKINS a/k/a Violet Barber Watkins by Janette Rice, as Attorney in Fact, per POA, as recorded in OR Book <u>1411</u>, Page <u>259-26</u> Nassau County, Florida

Tel, Raco

DAYTO A. BARBER by Janette Rice, as Attorney in Fact, per POA, as Recorded in OR Book <u>1411</u>, Page <u>261-262</u>, Nassau County, Florida

5 Rice

JANETTE B. RICE

YDA E. NIX GLE

By Janette Rice, as Attorney in Fact, per POA, as Recorded in OR Book <u>1411</u>, Page <u>20:24</u> Nassau County, Florida

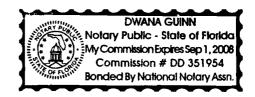
STATE OF FLORIDA

COUNTY OF NASSAU

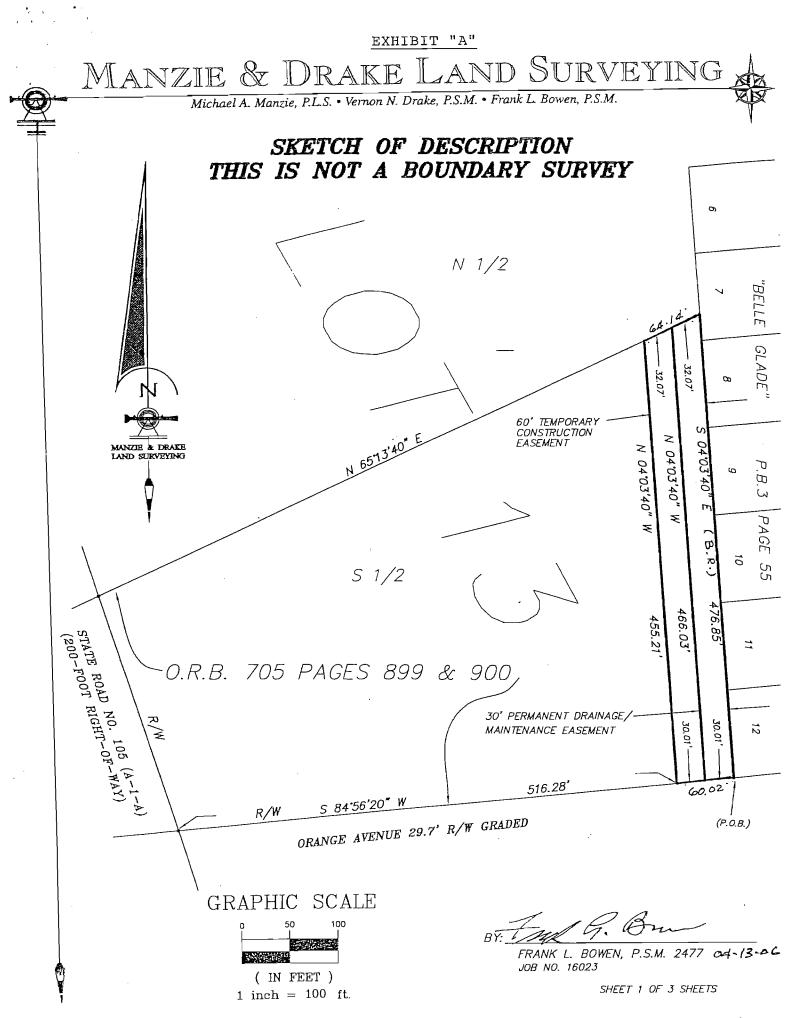
The foregoing instrument was acknowledged before me this $\underline{17^{+}}$ day of \underline{April} , 2007, by DAVID A. BARBER, VIOLET A. WATKINS, GLENDA E. NIX, by Attorney in Fact, Janette Rice, and JANETTE B RICE, individually, who is personally known to me or who has produced $\underline{FLDL}^{\#}R200 \cdot \underline{4722} \cdot \underline{46} \cdot \underline{624} \cdot \underline{0}$ as identification and who did take an oath. $E_{\#} \cdot \underline{404}/08$

(Juana Dur Dwana Guinn

NOTARY PUBLIC State of Florida at Large My Commission Expires:



h/anne/scott-road/barber-perpetual-maint-agmt



117 SOUTH 9TH STREET. FERNANDINA BEACH, FL 32034

Manzie & Drake Land Surveying

Michael A. Manzie, P.L.S. • Vernon N. Drake, P.S.M. • Frank L. Bowen, P.S.M.

LEGAL DESCRIPTION 30 FOOT PERMANENT DRAINAGE EASEMENT APRIL 13, 2006

A PORTION OF THE SOUTH ONE-HALF OF LOT 13, A SUBDIVISION OF A PORTION OF SECTION 15, TOWNSHIP 2 NORTH, RANGE 28 EAST, NASSAU COUNTY, FLORIDA, ACCORDING TO THE PLAT THEREOF RECORDED IN DEED BOOK "Y", PAGE 128, OF THE PUBLIC RECORDS OF NASSAU COUNTY, FLORIDA, BEING MORE PARTICULARLY DESCRIBED AS FOLLOWS:

BEGIN AT THE SOUTHWEST CORNER OF LOT 12, "BELLE GLADE", ACCORDING TO THE PLAT THEREOF RECORDED IN PLAT BOOK 3, PAGE 55, OF THE PUBLIC RECORDS OF NASSAU COUNTY, FLORIDA, BEING ALSO THE SOUTHEAST CORNER OF THE SOUTH ONE-HALF OF SAID LOT 13; THENCE SOUTH 84°56'20" WEST, ALONG THE SOUTHERLY LINE OF SAID LOT 13, AND ALONG THE NORTHERLY RIGHT-OF-WAY LINE OF ORANGE AVENUE (A 29.7 FOOT RIGHT-OF-WAY), A DISTANCE OF 30.01 FEET; THENCE NORTH 04°03'40" WEST, DEPARTING SAID RIGHT-OF-WAY, A DISTANCE OF 466.03 FEET TO THE NORTHERLY LINE OF THE SOUTH ONE-HALF OF SAID LOT 13, BEING ALSO THE NORTHERLY LINE OF LANDS DESCRIBED IN OFFICIAL RECORD BOOK 705, PAGES899-900, OF THE PUBLIC RECORDS OF NASSAU COUNTY, FLORIDA; THENCE NORTH 65°13'40" EAST, ALONG SAID NORTHERLY LINE, A DISTANCE OF 32.07 FEET TO THE NORTHEAST CORNER OF THE SOUTH ONE-HALF OF SAID LOT 13, BEING ALSO THE WESTERLY LINE OF SAID "BELLE GLADE"; THENCE SOUTH 04°03'40" WEST, ALONG SAID WESTERLY LINE, AND ALONG THE EASTERLY LINE OF THE SOUTH ONE-HALF LOT SAID LOT 13, A DISTANCE OF 476.85 FEET TO THE POINT OF BEGINNING.

CONTAINING 0.325 ACRES MORE OR LESS.

 FRANK L. BOWEN, P.S.M.
 0 ≠ -13 - 0 ⊂

 FLORIDA REGISTRATION NO. 2477

 JOB NO. 16023

SHEET 2 OF 3

INSTR # 200716999, OR Book 1500, Page 1516, Pages 6, Recorded 05/24/2007 at 08:34 AM, John A Crawford, Nassau County Clerk of Circuit Court Rec. Fee \$52.50 #1

This instrument prepared by: DAVID A. HALLMAN, Attorney at Law, Post Office Box 1010, Fernandina Beach, FL 32035.

PERPETUAL MAINTENANCE AGREEMENT

THIS AGREEMENT dated this <u>9th</u> day of <u>May</u>, 2007, by and between the BOARD OF COUNTY COMMISSIONERS OF NASSAU COUNTY, FLORIDA, a political subdivision of the State of Florida, hereinafter referred to as the "County", and DAVID A. BARBER, VIOLET A. WATKINS, JANETTE B. RICE, and GLENDA E. NIX, and their successors and assigns, whose address is 5052 First Coast Highway, #1, Fernandina Beach, FL 32034, hereinafter referred to as "Grantor".

FOR and IN CONSIDERATION of ten and no/100 Dollars (\$10.00), and other mutually agreed upon consideration, the parties agree as follows:

1. Grantor hereby grants to the County a perpetual maintenance easement in, over, under, upon, and through the real property set forth in the attached Exhibit "A".

 This perpetual maintenance easement shall be for the purpose of maintaining stormwater drainage ditch(s), including pipes.

3. This perpetual maintenance easement is required due to the County's Scott Road Drainage Project.

4. County shall have the right to enter upon the property described in Exhibit "A" for the purposes set forth herein. The entry shall be at anytime and may include personnel and equipment.

5. The County agrees that in the event of service or repairs to any drainage lines, performed under this perpetual easement, wherein the surface condition of the property is disturbed, that the County will ensure that said surface condition of the land is returned to a comparable state to that prior to the commence of the repairs or service.

6. The maintenance easement shall run with the property and include Grantor's successors, assigns, and heirs. Should Grantor sell the main fee property, Grantor shall notify the County and shall provide copies of the notification to the buyer(s) and an acknowledgement by the Buyers of the easement.

7. This Agreement shall be recorded.

8. This Agreement is to be construed as though made in and to be performed in the State of Florida and is to be governed by the laws of Florida in all respects without

reference to the laws of any other state or nation. The venue of any action taken pursuant to this Contract shall be in Nassau County, Florida.

9. Grantor has read this Agreement and understands the provisions set forth herein, and Grantor has the authority to execute said Agreement.

10. Should either party seek to enforce this Agreement, the prevailing party shall be entitled to attorney's fees and costs.

11. Time is of the essence.

BOARD OF COUNTY COMMISSIONERS NASSAU COUNTY, FLORIDA

Its: Chairman

Attest as to Chairman's Signature:

JOHN A. CRAWFORD Its: Ex-Officio Člerk

Approved as to form by the Nassau County Attorney

DAVID A. HALLMAN

(Signatures continued on next page)

REVIEWED BY GENE KNAGA DEPUTY COMPTROLLER -DATE 5/9/0-

"GRANTOR"

VIØLET Á. WATKINS

a/k/a Violet Barber Watkins by Janette Rice, as Attorney in Fact, per POA, as recorded in OR Book <u>1411</u>, Page <u>259-266</u> Nassau County, Florida

El Reca

DAYTO A. BARBER by Janette Rice, as Attorney in Fact, per POA, as Recorded in OR Book <u>1411</u>, Page <u>261-262</u>, Nassau County, Florida

B hice

JENETTE B. RICI

GLENDA E. NIX

By Janette Rice, as Attorney in Fact, per POA, as Recorded in OR Book <u>1411</u>, Page <u>263-244</u> Nassau County, Florida


STATE OF FLORIDA

COUNTY OF NASSAU

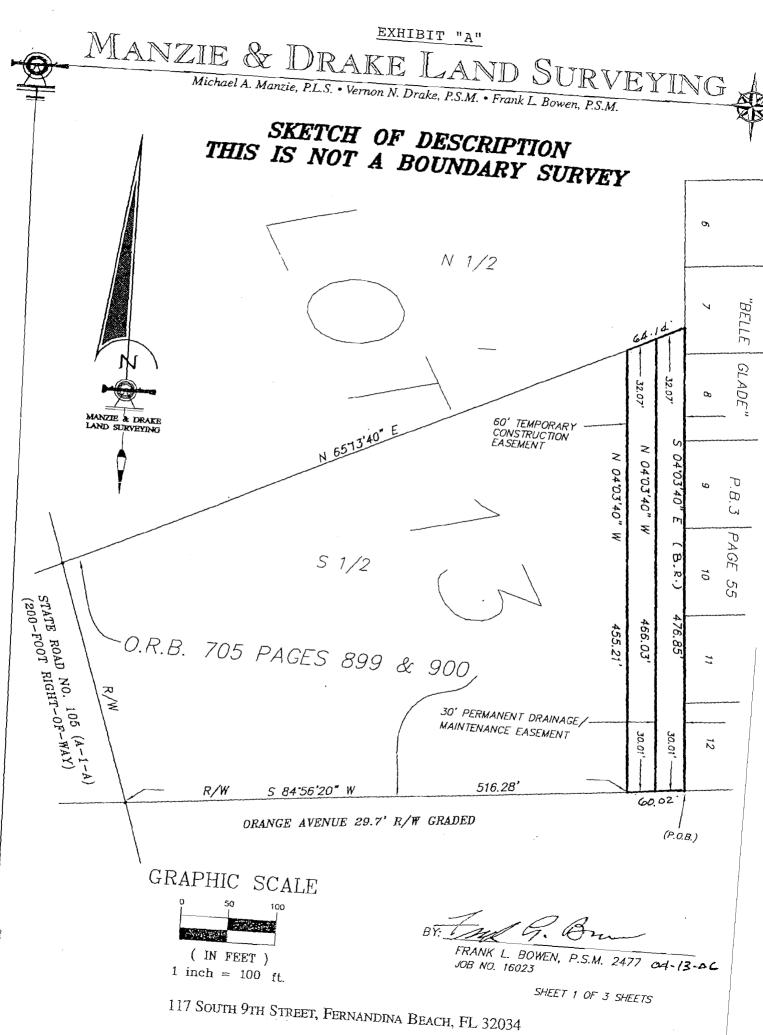
The foregoing instrument was acknowledged before me this $\underline{17^{+}}$ day of \underline{April} , 2007, by DAVID A. BARBER, VIOLET A. WATKINS, GLENDA E. NIX, by Attorney in Fact, Janette Rice, and JANETTE B RICE, individually, who is personally known to me or who has produced $\underline{FLDL}^{\#}R200\cdot\underline{F22}-\underline{46}\cdot\underline{624}\cdot\underline{0}$ as identification and who did take an oath. $E_{\#}\cdot\underline{404}/08$

Dwana Guinn

NOTARY PUBLIC State of Florida at Large My Commission Expires:



h/anne/scott-road/barber-perpetual-maint-agmt



Manzie & Drake Land Surveying

Michael A. Manzie, P.L.S. • Vernon N. Drake, P.S.M. • Frank L. Bowen, P.S.M.

LEGAL DESCRIPTION 30 FOOT PERMANENT DRAINAGE EASEMENT APRIL 13, 2006

A PORTION OF THE SOUTH ONE-HALF OF LOT 13, A SUBDIVISION OF A PORTION OF SECTION 15, TOWNSHIP 2 NORTH, RANGE 28 EAST, NASSAU COUNTY, FLORIDA, ACCORDING TO THE PLAT THEREOF RECORDED IN DEED BOOK "Y", PAGE 128, OF THE PUBLIC RECORDS OF NASSAU COUNTY, FLORIDA, BEING MORE PARTICULARLY DESCRIBED AS FOLLOWS:

BEGIN AT THE SOUTHWEST CORNER OF LOT 12, "BELLE GLADE", ACCORDING TO THE PLAT THEREOF RECORDED IN PLAT BOOK 3, PAGE 55, OF THE PUBLIC RECORDS OF NASSAU COUNTY, FLORIDA, BEING ALSO THE SOUTHEAST CORNER OF THE SOUTH ONE-HALF OF SAID LOT 13; THENCE SOUTH 84°56'20" WEST, ALONG THE SOUTHERLY LINE OF SAID LOT 13, AND ALONG THE NORTHERLY RIGHT-OF-WAY LINE OF ORANGE AVENUE (A 29.7 FOOT RIGHT-OF-WAY), A DISTANCE OF 30.01 FEET; THENCE NORTH 04°03'40" WEST, DEPARTING SAID RIGHT-OF-WAY, A DISTANCE OF 466.03 FEET TO THE NORTHERLY LINE OF THE SOUTH ONE-HALF OF SAID LOT 13, BEING ALSO THE NORTHERLY LINE OF LANDS DESCRIBED IN OFFICIAL RECORD BOOK 705, PAGES899-900, OF THE PUBLIC RECORDS OF NASSAU COUNTY, FLORIDA; THENCE NORTH 65°13'40" EAST, ALONG SAID NORTHERLY LINE, A DISTANCE OF 32.07 FEET TO THE NORTHEAST CORNER OF THE SOUTH ONE-HALF OF SAID LOT 13, BEING ALSO THE WESTERLY LINE OF SAID "BELLE GLADE"; THENCE SOUTH 04°03'40" WEST, ALONG SAID WESTERLY LINE, AND ALONG THE EASTERLY LINE OF THE SOUTH ONE-HALF LOT SAID LOT 13, A DISTANCE OF 476.85 FEET TO THE POINT OF BEGINNING.

CONTAINING 0.325 ACRES MORE OR LESS.

FRANK L. BOWEN, P.S.M. 07-13-0C FLORIDA REGISTRATION NO. 2477 JOB NO. 16023

SHEET 2 OF 3